

## • LEGEND •

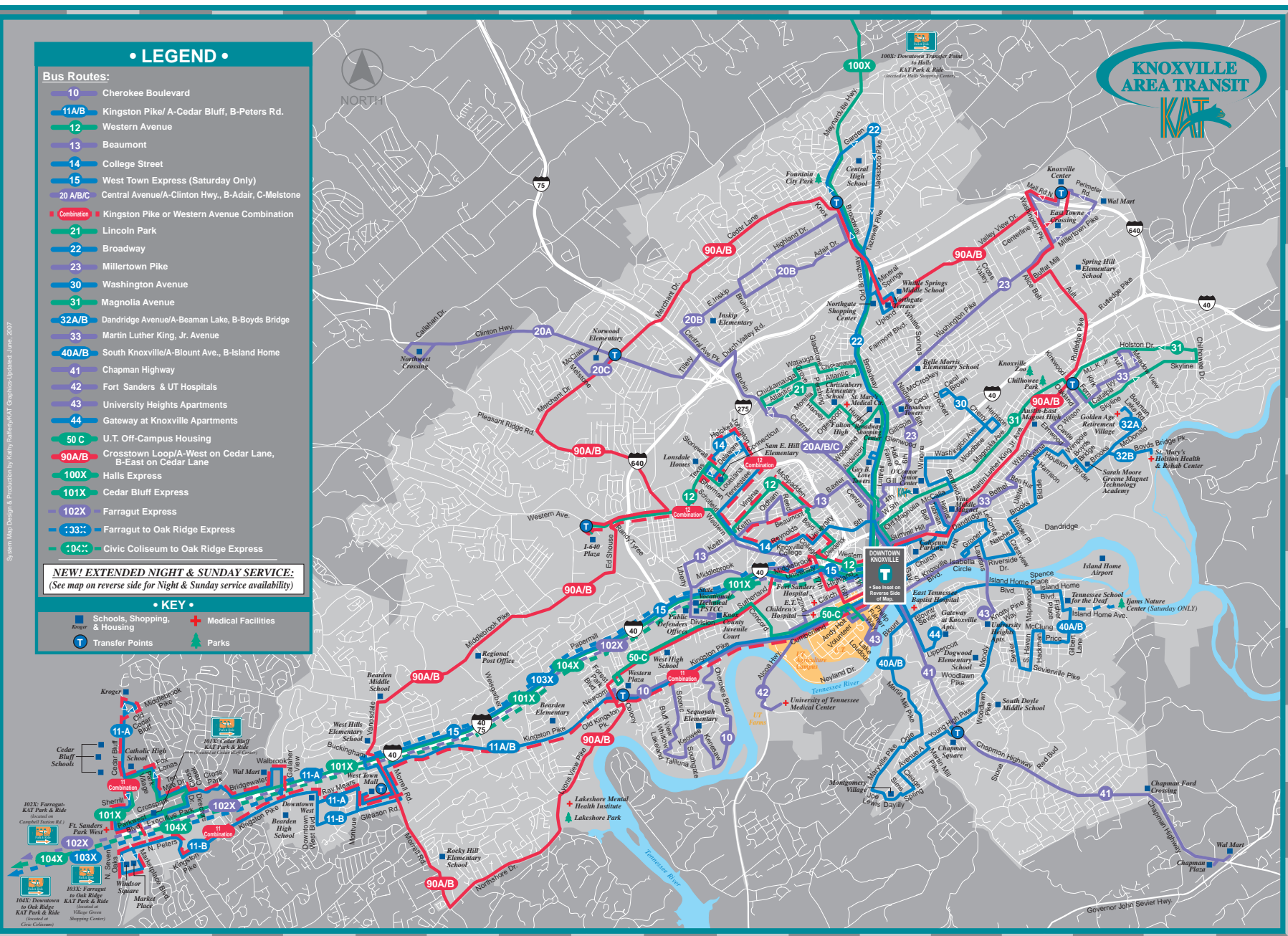
### Bus Routes:

- 10 Cherokee Boulevard
- 11A/B Kingston Pike/ A-Cedar Bluff, B-Peters Rd.
- 12 Western Avenue
- 13 Beaumont
- 14 College Street
- 15 West Town Express (Saturday Only)
- 20 A/B/C Central Avenue/A-Clinton Hwy., B-Adair, C-Melstone
- Combination Kingston Pike or Western Avenue Combination
- 21 Lincoln Park
- 22 Broadway
- 23 Millertown Pike
- 30 Washington Avenue
- 31 Magnolia Avenue
- 32A/B Dandridge Avenue/A-Beaman Lake, B-Boys Bridge
- 33 Martin Luther King, Jr. Avenue
- 40A/B South Knoxville/A-Blount Ave., B-Island Home
- 41 Chapman Highway
- 42 Fort Sanders & UT Hospitals
- 43 University Heights Apartments
- 44 Gateway at Knoxville Apartments
- 50 C U.T. Off-Campus Housing
- 90A/B Crosstown Loop/A-West on Cedar Lane, B-East on Cedar Lane
- 100X Halls Express
- 101X Cedar Bluff Express
- 102X Farragut Express
- 103X Farragut to Oak Ridge Express
- 104X Civic Coliseum to Oak Ridge Express

**NEW! EXTENDED NIGHT & SUNDAY SERVICE:**  
(See map on reverse side for Night & Sunday service availability)




























### • KEY •

- Schools, Shopping, & Housing
- Medical Facilities
- Transfer Points
- Parks



## • LEGEND •

### Bus Routes:

-  10 Cherokee Boulevard
-  11A/B Kingston Pike/ A-Cedar Bluff, B-Peters Rd.
-  12 Western Avenue
-  13 Beaumont
-  14 College Street
-  15 West Town Express (Saturday Only)
-  20 A/B/C Central Avenue/A-Clinton Hwy., B-Adair, C-Melstone
-  Combination Kingston Pike or Western Avenue Combination
-  21 Lincoln Park
-  22 Broadway
-  23 Millertown Pike
-  30 Washington Avenue
-  31 Magnolia Avenue
-  32A/B Dandridge Avenue/A-Beaman Lake, B-Boys Bridge
-  33 Martin Luther King, Jr. Avenue
-  40A/B South Knoxville/A-Blount Ave., B-Island Home
-  41 Chapman Highway
-  42 Fort Sanders & UT Hospitals
-  43 University Heights Apartments
-  44 Gateway at Knoxville Apartments
-  50 C U.T. Off-Campus Housing
-  90A/B Crosstown Loop/A-West on Cedar Lane, B-East on Cedar Lane
-  100X Halls Express
-  101X Cedar Bluff Express
-  102X Farragut Express
-  103X Farragut to Oak Ridge Express
-  104X Civic Coliseum to Oak Ridge Express

***NEW! EXTENDED NIGHT & SUNDAY SERVICE:***  
*(See map on reverse side for Night & Sunday service availability)*

## • KEY •



Schools, Shopping,  
& Housing



Medical Facilities



Transfer Points



Parks

**• DOWNTOWN INSET •**  
**KAT Transfer Point-Main Connection**

**Legend:**

- Bus Stop
- Transfer Point
- Landmark
- Public Parking
- Public Restroom
- Public Drinking Water
- Public Bicycle Rack
- Public Art
- Public Space
- Public Building
- Public Office
- Public Library
- Public Museum
- Public Theater
- Public Performance Space
- Public Market
- Public Food Service
- Public Recreation
- Public Transportation
- Public Safety
- Public Health
- Public Education
- Public Employment
- Public Housing
- Public Social Services
- Public Community Center
- Public Senior Center
- Public Youth Center
- Public Child Care
- Public Early Childhood Education
- Public Adult Education
- Public Vocational Training
- Public Job Training
- Public Career Development
- Public Financial Services
- Public Insurance
- Public Legal Services
- Public Social Work
- Public Counseling
- Public Substance Abuse Treatment
- Public Mental Health Services
- Public Physical Therapy
- Public Occupational Therapy
- Public Speech Therapy
- Public Music Therapy
- Public Art Therapy
- Public Dance Therapy
- Public Drama Therapy
- Public Music Therapy
- Public Art Therapy
- Public Dance Therapy
- Public Drama Therapy

**Map Labels:**

**Streets:** Broadway, Western Ave, Main St, Cumberland Ave, Church Ave, Union Ave, Summit Hill Dr, Vine St, Wall Ave, Gay St, Market St, Clinch Ave, Hill Ave, Neyland Dr.

**Landmarks:** Knoxville Convention Center, U.T. Conference Center, Y.M.C.A., Hilton Hotel, Levenson McGhee Library, Downtown Federal Building, KAT Main Connections Downtown Transfer Point, Knoxville Fire Station-Headquarters, Knoxville Police Station, Knoxville City Hall, Knoxville Public Library, Knoxville Museum of Art, Knoxville Zoo, Knoxville Botanical Garden, Knoxville Convention Center, U.T. Conference Center, Y.M.C.A., Hilton Hotel, Levenson McGhee Library, Downtown Federal Building, KAT Main Connections Downtown Transfer Point, Knoxville Fire Station-Headquarters, Knoxville Police Station, Knoxville City Hall, Knoxville Public Library, Knoxville Museum of Art, Knoxville Zoo, Knoxville Botanical Garden.

**Other Labels:** Chamber Partnership, Summit Towers, Crown Plaza, Baker Parking, TWA Towers, Public Parking, Public Restroom, Public Drinking Water, Public Bicycle Rack, Public Art, Public Space, Public Building, Public Office, Public Library, Public Museum, Public Theater, Public Performance Space, Public Market, Public Food Service, Public Recreation, Public Transportation, Public Safety, Public Health, Public Education, Public Employment, Public Housing, Public Social Services, Public Community Center, Public Senior Center, Public Youth Center, Public Child Care, Public Early Childhood Education, Public Adult Education, Public Vocational Training, Public Job Training, Public Career Development, Public Financial Services, Public Insurance, Public Legal Services, Public Social Work, Public Counseling, Public Substance Abuse Treatment, Public Mental Health Services, Public Physical Therapy, Public Occupational Therapy, Public Speech Therapy, Public Music Therapy, Public Art Therapy, Public Dance Therapy, Public Drama Therapy.

\* Buses DO NOT pick up or drop off on Hensley Street.